



2023-2024 CAPITAL IMPROVEMENT PROGRAM UPDATE

April 17, 2024

AGENDA

Capital Improvement Program (CIP) Overview Construction Projects Design Projects



CAPITAL IMPROVEMENT PROGRAM STAFF

MOLLY TRUJILLO
CIP MANAGER

JON NELSON CIP PROJECT MANAGER NICOLE HARWELL

CIP PROJECT

MANAGER



CAPITAL IMPROVEMENT PROGRAM (CIP)

Projects Include:

- Stream Channel Improvements
 - Grade Control
 - Bank Stabilization
- Regional Water Quality and Detention Ponds
- Culvert Crossings
- Storm Sewer System Improvements
- Pipe Rehabilitation (separate presentation)
- Drone Inspections (future presentation)

CAPITAL IMPROVEMENT PROGRAM (CIP)

SEMSWA CAPITAL PROJECT PRIORITIZATION 10+ YEAR PLAN <u>FUTURE PROJECTS</u> (NOT YET BUDGETED FOR) SORTED BY RANKING

ANKED ON: 8/22/2023 - Updated added Project on 9/11/2023

			1000				
Project	Basin	City / County	RATING CATEGORIES & SCORING				
			FUNCT (40%)	SAFETY (30%)	EKTNL (20%)	ENVRM (10%)	ADI BANK
Riney Creek Tower Rol to Orchard Rd	Piney Creek	V.	- 63	- 2	2	2	1
Big Dry Dreek Reach 7 Upstream Cherrywood Cir to doll bewend Park	Big Dry Crook	City		- 2	2	1 1	2
Cherry Creek Krager and Tributary Updnesm Parker Acad	Cherry Creek	City	2	- 2	1	- 0	3
Dave Creek fordan Road to Pond D-2 Stormsewer Improvements	Down Crook	W. Commonwealth	2	- 2	2		4
Big Dry Cosek Reach 10 Cherry Knolls Park Upstream of Asspalsos Rd	fig Dry Creek	OW	1	- 2	. 2	- 1	- 5
Cottonwood Creek Bowistream of Easter Ave (Reach C-9)	Cottorwood Creek	City	2	- 34	- 1	- 2	- 6
Lorer Treet Creek Pond L-11 Restolis	Loner Freie Crenit	City	2	1	- 1	7	7
Big Dry Crees Nobles Road Triautary Colorado Blvd to Arapahoe Rd	Big Dry Creek	City	2	1.1	1	1	- 8
Big Dry Creek Reach BideKoevend Park to University	Big Dry Creek	City	2	1	3	- 1	9
Cottonwood Creek Upstream Inverness Drive East (Reach C-13)	Cottorwood Creek	County	2	1	1	- 1	10
Little Dry Greek Headwall Upstream of Spruce St.:	Little Dry Creek	City	2	.1	1	- 1	- 11
Spring Creek Otero to Mineral Ave	Spring Creek	City	- 2	13	13		-12
Big Dry Creek Nobies Road Trioutary at Arapahoe Rd Stormsewer Improvements	Big Bry Creek	City	2	- 2	0		13
Pinery Greek Reach 7 Phase 2	Piney Creek	County	1	- 2	3	7	14
Big Dry Creek Tributary A University to Jaini son Ave	Big Dry Creek	City	1	72	1	- 1	- 15
Little City Creek Liberty Hills Tributary at Fairfier Way	Utitle Dry Creek	City	1	- 2	1	- 1	16
Littles Creek Drainage Improvements Geddes Ave to Pennslyvania St	Unitles Creek	City	- 12	9.1	- 1		17
Littles Creek Floody ain improvements Pennsylvania St Broadway	Dittles Creek	Dity	2	- 1	1 3		38
one Tree Creek Tributary Stormsewer at Revere Plwy	Lane Tree Creek	City	2	3 (1	- 4		19
Cottonwood Creek Easter to Inverness by (Reach C-10)	Cottonwood Creek	County	1	1	2	1	20
Cottonwood Creek Triputary C Downstream of Invertion Dr W (Resch I-3)	Cottonwood Creek	County	1	1	2	1	21
Spring Creek Milneral Ave to Dry Creek Rd	Spring Creek	County	- 2	-1	.0	- 1	22
Cherry Creek Tributary at Baar Perk	Cherry Creek	County	1	1	2	- 1	21
Greenwood Guich at Palos Verdes Park	Greenwood Gulch	Oty.	1	- 2	. 0	5 A.	24
Big Dry Creek Reach 12 Phase 2 D/S of Dry Creek Rd (and DS of previous project)	Big Dry Creek	City	1	- 1	1	. 1	- 25
Cottonwood Creek Caley West Pond to LEC Pond (Reach C-7)	Cattorwood Creek	City	1		1	1.0	56
Cottonwood Creek Downstream Inventess Orive East (Reach C-13)	Contenwood Creek	County	1	- 1	1	- 1	27
Cottonyward Creek Doeinstream Inverness Orise South (Reach C-16)	Cottonwood Creek	Douglas	X	1	- 4	1	28
Cottonwood Creek Downstream of Caley West Pond (Reach C-6)	Cottonwood Creek	City	- 4	1	1	i	25
Cottomwood Crack Upstreem Inversess Drive Best (Reach C-11)	Cottonwood Cresk	Самту	1	- 1	3	- 5	30
little Dry Covek at Georgetown Village	Little Dry Creek	City	1	1	2	- 1	31
William Crock Fox Hill Park fi to U/S Dry Crock Road	Willow Crack	City:	1	1	1	1	32
Windmili Creek Upstream of Pond W-4	Windmill Creek	County	1	- 1	4		33
Arapation County - Warmeda Improvements - Guir Club to Hervest Rd	Coal Creek	Country	1	- 1	3	.0	34
Anapation County - Gun Club Williaming - Quinny Smith to Aurera Plony	Leve Toll Gater	Country	1	- 1	- 3		35
Arapahoe County - Yale Ave. and Holly St. Corridor Improvements	Harvard Gulch	County	- 4	- 1	1		36
Cottonwood Creek Tributary C Downstream of Inversors On E (Ricospilain) (Reach 1-2)	Cottonwood Crack	County	- 4	- 1	- 1	. 0	37
Willow Creek East Tributary	Willow Creek	City	1	2.4	-1		38
Big Cry Creek Nobies Read Trioctary Angolhoe Rd to University Blvd	Big Dry Crimik	City	1	- 1	0	- 0	30
lig Dry Creek Reach 13 Colorado Blvd to Dry Creek Ad	Big Dry Creek	City	21	- 3	-0	3	40
Cuttorwood Creek Havaria Tributary Havana to Briarwood Ave	Cottonwood Creek	City	1	0	1.5	1	41
Lone Tree Creek Upstream of Broncos Parkway	Lone Tree Creek	County	1	. 0	/4	1	42
Spring Creek Point at Mineral Ave	Spring Creek	City	1	.0	1	- 1	43
Windmill Creek Downstream of Freemont	Windrell Creek	City	1	. 0		1	. 44
Windmill Creek Potoniac St to Blackhowk St.	Windmill Creek	City		. 0	4	3	45
Cottonwood Creek Peons I no 8 Sediment Forebay C/S of Roundabout	Cottonwood Creek	City	1	.0	.0	1	-46
Windmill Creek Blackhawk Water Quality Pond	Windmill Creek:	City	1	0	. 0	-0	47
Dove Creek Brancos Plows to Poind D-2	Dove Creek	City	- 0	D	1	1	48


Projects Identification

- Major Drainageway and Outfall Master Plans
- FEMA Floodplain Mapping
- Stream Inventory and Asset Management Data
- Staff field observations
- Partner agency requests

Project Ranking Criteria

- Function
- Safety
- External
- Environmental









CIP PROJECT RANKING CRITERIA

Function

- Aging infrastructure replacement
- Increased capacity needs

<u>Safety</u>

- Risk to Public
- Utilities
- Infrastructure

External


Requests to address drainage and flooding issues

Environment

- Increased Water Quality
- Improved Vegetation

CIP PROJECT PHASES











TYPICAL PROJECT TIMELINE

Construction & Restoration Alternatives Analysis & Preliminary Design YEAR 1 YEAR 3 YEAR 4... YEAR 2 Restoration Monitoring Final Design & Permitting and Permit Closure



CONSTRUCTION PROJECTS

Dove Creek Otero to Pond D-1 Channel Improvements²

Big Dry Creek at South Suburban Golf Course Channel Improvements¹

Little Dry Creek Hunters Hill Tributary Storm Sewer Improvements

Big Dry Creek Arapahoe Road Bridge Replacement³

Orchard Road Widening and Storm Sewer Improvements³

Unnamed Creek Reach 9 Channel Improvements¹

Project partnerships with MHFD¹ CCBWOA² City of Centennial³


CONSTRUCTION **PROJECTS**




DOVE CREEK OTERO AVENUE TO BRONCOS PKWY

- Channel Stabilization and Grade Control
- Coordination with new Development Outfalls
- Pond D-1 Water
 Quality Improvements
- In partnership with CCBWQA



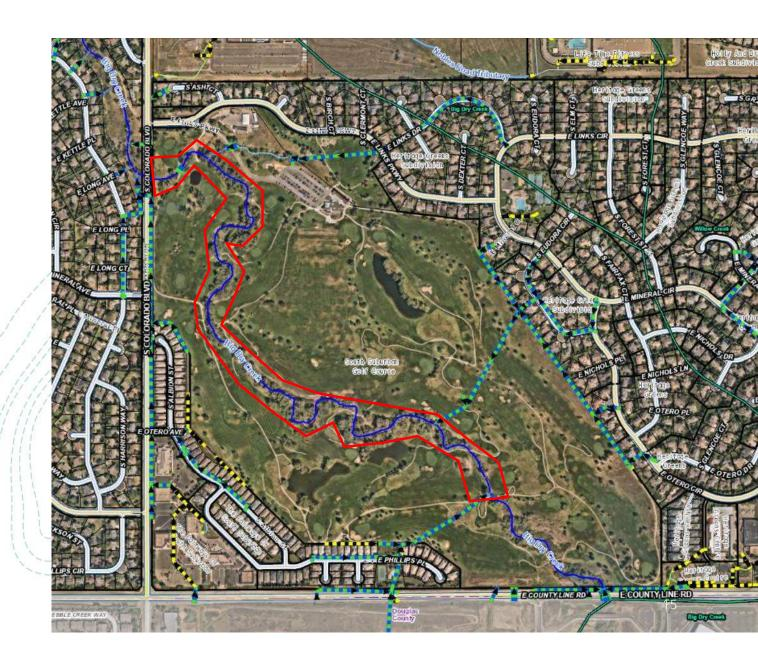






BIG DRY CREEK AT SOUTH SUBURBAN GOLF COURSE CHANNEL IMPROVEMENTS

- Channel Stabilization and Grade Control
- Improved Golf Cart and Maintenance Access Crossings
- In Partnership with MHFD and SSPRD

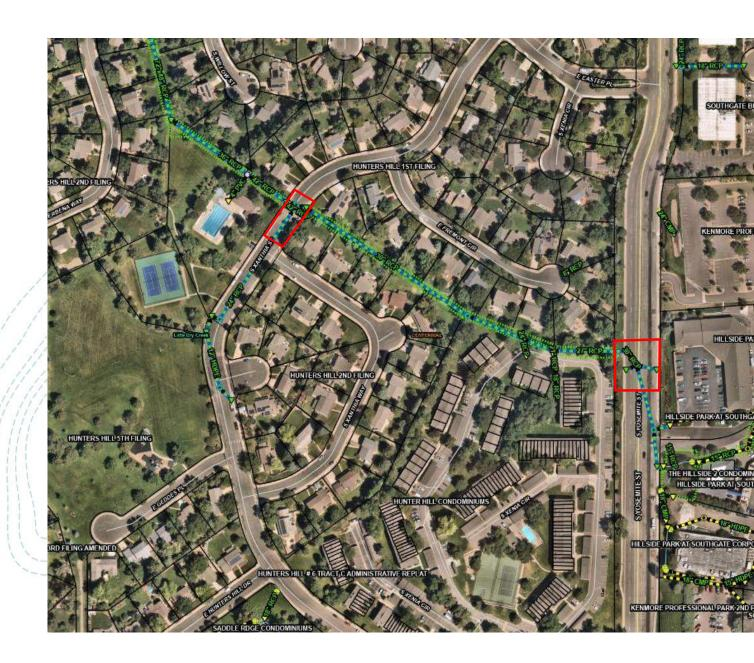







LITTLE DRY CREEK HUNTERS HILL TRIBUTARY STORM SEWER IMPROVEMENTS

 Additional Storm Sewer Inlets to Improve System Capacity



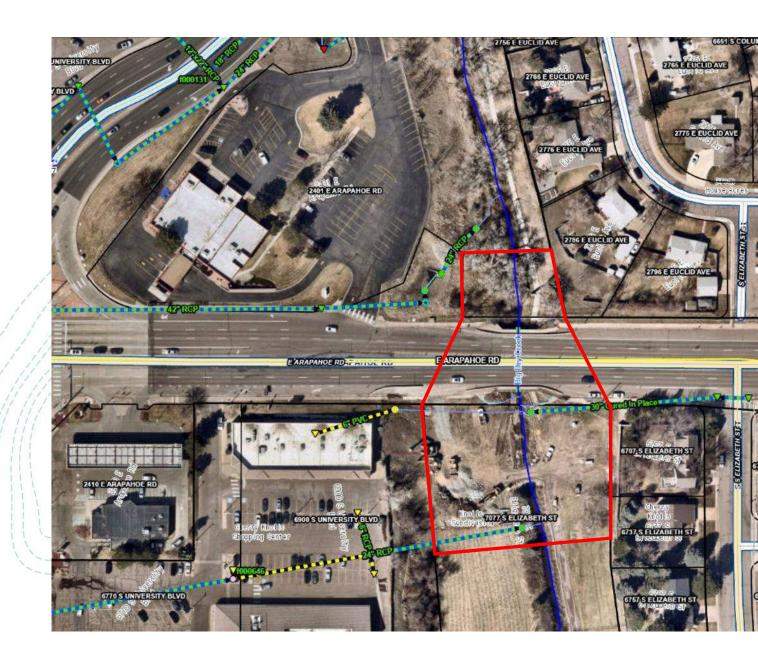






BIG DRY CREEK ARAPAHOE ROAD BRIDGE REPLACEMENT

- Channel Stabilization
- Boulder Drop Structure Replacement
- Improved Storm Sewer System
- Larger Bridge Opening to Convey Flood Flows
- In Partnership with City of Centennial









ORCHARD ROAD WIDENING

- Storm Sewer Improvements
- In Partnership with City of Centennial





UNNAMED CREEK REACH 9 CHANNEL IMPROVEMENTS

- Grade Control and Channel Improvements
- Improved Maintenance Path Alignment
- In partnership with MHFD









DESIGN PROJECTS

DESIGN PROJECTS

Willow Creek County Line to Quebec Channel Improvements¹

Piney Creek Reach 1 & 2 Parker Road to Confluence Channel Improvements²

Cottonwood Creek Downstream of Briarwood Ave Channel and Pond Improvements=

Piney Creek Reach 4 at Orchard Road Channel Improvements 1,2

Lee Gulch at Clarkson Culvert and Channel Improvements

Little Dry Creek Easter to Holly Dam Channel Improvements¹

Dutch and Raccoon Creek to S. Platte Canyon Road Channel Improvements¹

Happy Canyon Creek Jordan Rd to Broncos Pkwy Channel Improvements^{1,2}

Cherry Creek Reaches 3 to 4 at Arapahoe Road Stream Reclamation 1, 2,4

West Spring Creek Downstream of Phillips Ave Channel Improvements⁵

Project partnerships with MHFD¹, CCBWQA², City of Centennial³, City of Aurora⁴, SSPRD⁵

WILLOW CREEK QUEBEC TO COUNTY LINE

- Channel Stabilization and Grade Control
- In Partnership with MHFD







PINEY CREEK REACH 1&2 PARKER ROAD TO CHERRY CREEK CONFLUENCE

- Channel Stabilization and Grade Control
- Exposed Utility Crossing
- In Partnership with CCBWQA

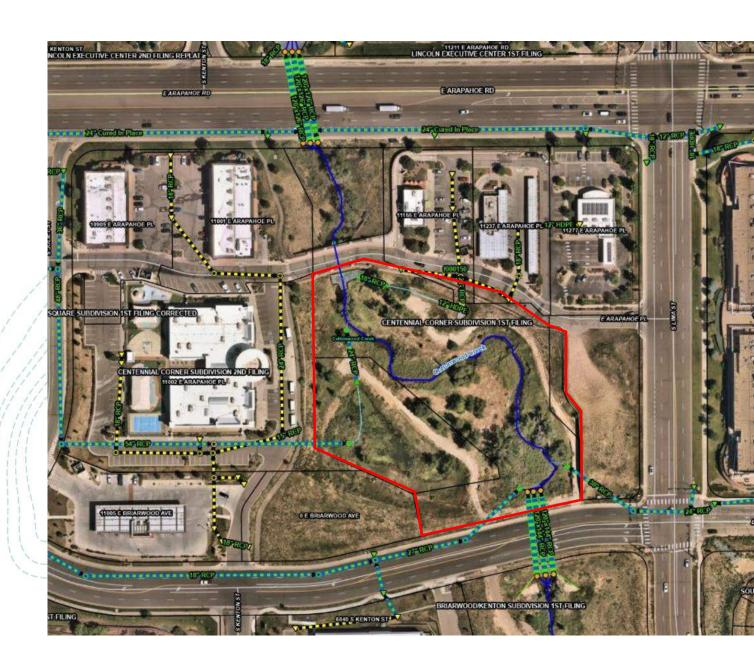






COTTONWOOD CREEK DOWNSTREAM OF BRIARWOOD AVENUE CHANNEL AND POND IMPROVEMENTS

- Channel Stabilization and Grade Control
- Retrofit Development Ponds







PINEY CREEK REACH 4 AT ORCHARD CHANNEL IMPROVEMENTS

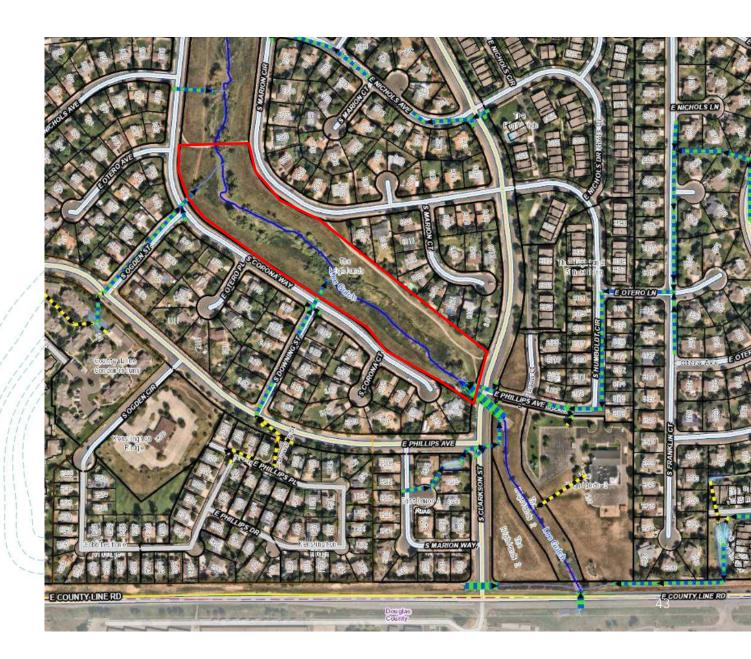
- Channel Stabilization and Grade Control
- In Partnership with MHFD and CCBWQA






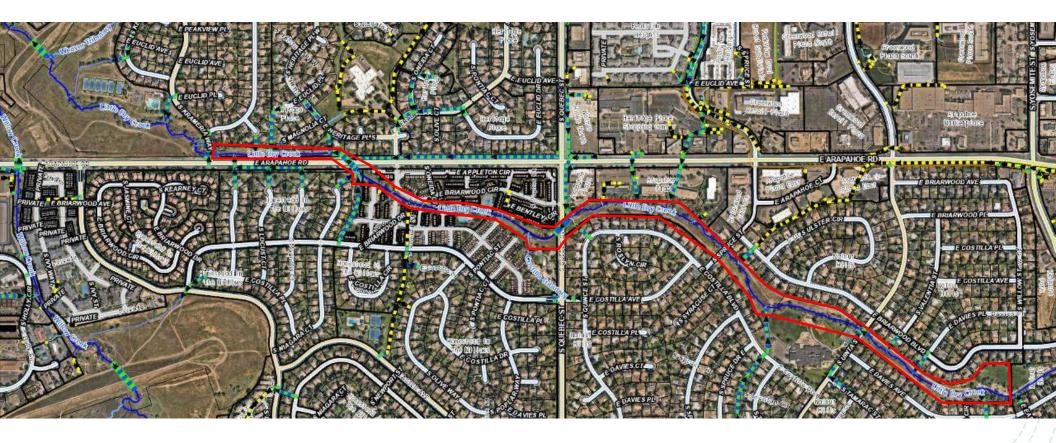
LEE GULCH AT CLARKSON

- Channel Improvements to Restore Flood Conveyance Capacity
- Restore Culvert Capacity








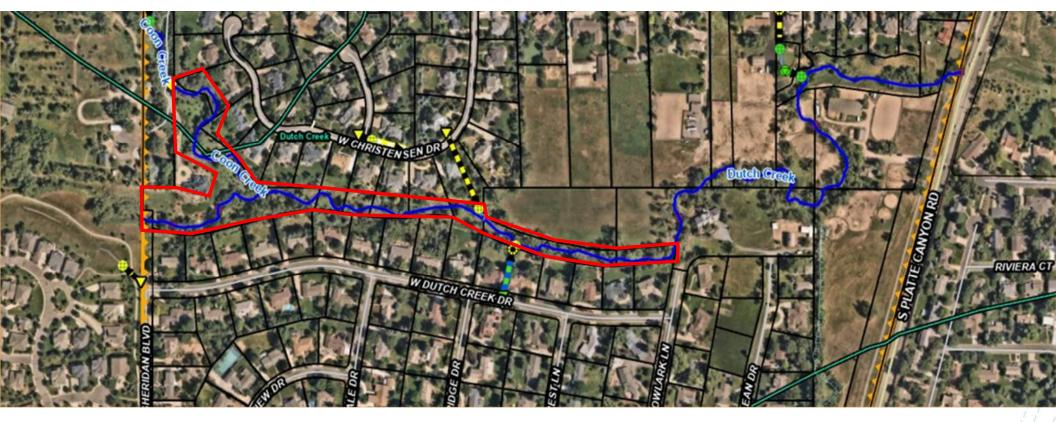


LITTLE DRY CREEK EASTER TO HOLLY DAM

- Channel Stabilization, Grade Control needed for exposed sanitary sewer manholes
- In Partnership with MHFD








DUTCH AND RACCOON CREEK TO S. PLATTE CANYON ROAD CHANNEL IMPROVEMENTS

- Channel Stabilization and Grade Control
- In Partnership with MHFD






HAPPY CANYON CREEK

- Channel Stabilization and Grade Control
- Proposed Permanent Sediment Catchment Facility
- In partnership with MHFD and CCBWQA









CHERRY CREEK
REACHES
3 TO 4 AT
ARAPAHOE
ROAD STREAM
RECLAMATION

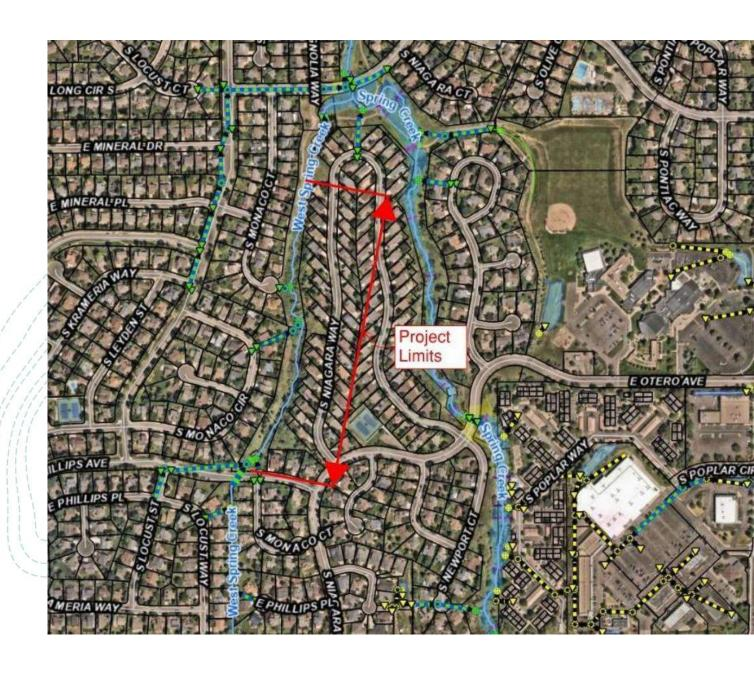
- Channel Reclamation
- In Partnership with MHFD & CCBWQA






WEST SPRING
CREEK
DOWNSTREAM
OF PHILLIPS
AVENUE
CHANNEL
IMPROVEMENTS

- Channel Stabilization and Grade Control
- Replace Timber Retaining Walls
- In Partnership with SSPRD







THANK YOU